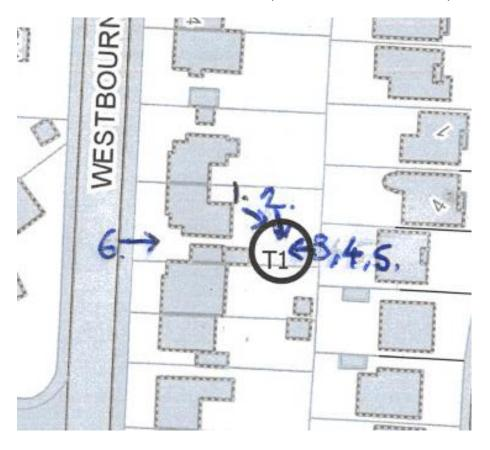
# 2022/00005/TREE- 200, WESTBOURNE ROAD, PENARTH



Pictures 1, 2, 3, 4 and 5 are taken from within the garden of no. 200.

1.



2.




3.



4.



5.





Site Photos from August 2020 – taken from Cwrt-Yr-Ala Road






ENF/2020/0286/PC - Land to the South East of Caerau Ely Football Grounds





Site Photos from March 2022 - taken from Cwrt-Yr-Ala Road





ENF/2020/0286/PC - Land to the South East of Caerau Ely Football Grounds





Photos from August 2022 - taken from Cwrt-Yr-Ala Road







ENF/2020/0286/PC - Land to the South East of Caerau Ely Football Grounds





### Site Location



2021/01405/FUL - Sefton Quarry, Penmark

Site photograph 1 – view from public footpath to the west (Nov 2021)



2021/01405/FUL - Sefton Quarry, Penmark



Site photograph 3 – area of rubble deposit outside of red line area of the planning application (Nov 2021)



2021/01405/FUL - Sefton Quarry, Penmark

## Site photograph 4 – site interior (Nov 2021)





2021/01405/FUL - Sefton Quarry, Penmark

Site photograph 6 – site interior (July 2022)



2021/01405/FUL - Sefton Quarry, Penmark

# Site photograph 7 – site interior (July 2022)




2021/01405/FUL - Sefton Quarry, Penmark

Site photograph 8 – site interior (July 2022)



2021/01405/FUL - Sefton Quarry, Penmark

## Site photograph 9 – site interior (July 2022)





2021/01405/FUL - Sefton Quarry, Penmark



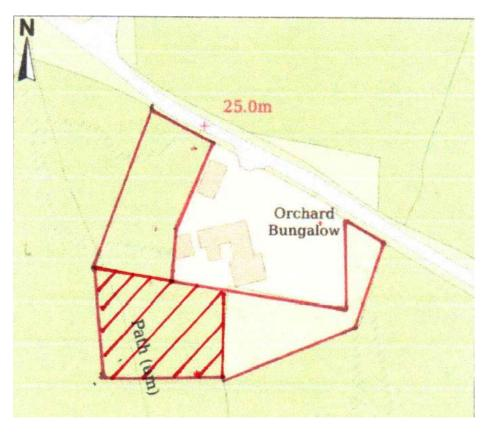
### Site photograph 12 - site interior (July 2022)



2021/01405/FUL - Sefton Quarry, Penmark

#### 2022/00440/FUL

#### Site Location



## Site photograph 1 – site interior



2022/00440/FUL – Orchard Bungalow, St Mary Church

### 2022/00440/FUL

## Site photograph 2 – site interior



2022/00440/FUL – Orchard Bungalow, St Mary Church

## Site photograph 3 – site interior



## Site photograph 4 – site interior



Site photograph 5 – view from northwest (from highway) toward the site



2022/00440/FUL – Orchard Bungalow, St Mary Church

### 2022/00440/FUL

Site photograph 6 – view from northwest toward site from field gate (highway verge)




2022/00440/FUL – Orchard Bungalow, St Mary Church

Site photograph 7 – view from southeast toward site from the highway



2022/00440/FUL – Orchard Bungalow, St Mary Church

Site photograph 8 – existing garden area



2022/00440/FUL – Orchard Bungalow, St Mary Church